DECEMBER 2023 ADA TRANSITION PLAN

PREPARED FOR THE VILLAGE OF BLUFFTON



Lima/Allen County REGIONAL PLANNING COMMISSION

Introduction
Legal Requirements1
Obstacles to the Public Rights of Way 2
Barrier Removal Priorities
 Accessibility Condition
Schedule5
Responsible Individual 6
Public Input6
Appendices:A: Public Rights-of-Way InventoryB: Public Comment/Concern and Response FormC: ODOT Design SpecificationsD: ADA Policy StatementE: Public NoticeF: Map A – Village Owned Parcels

TABLE OF CONTENTS

INTRODUCTION

The purpose of this Plan is to ensure that the Village of Bluffton creates reasonable, accessible paths of travel in the public right-of-way for everyone, including people with disabilities. The Village of Bluffton is continuing a significant and long-term commitment to improve and maintain the accessibility of those pedestrian facilities located within public right-of-way. Recognizing that some gaps and barriers exist, the Transition Plan works to identify physical barriers and prioritize those improvements that should be made throughout the Village of Bluffton. This Transition Plan describes existing conditions and promotes policies and programs to enhance overall pedestrian accessibility.

ADA Compliance Item	Public Entity (50+ Employees)	Public Entity (<50 Employees)
General ADA Compliance- Provision of accessibility to public services, programs and activities	Required	Required
Provide Public Notice- Make Information publicly available regarding the ADA provisions and their applicability to the agency's services, programs and activities	Required	Required
Conduct a Self-Evaluation - Evaluate current services, policies and practices for ADA compliance; and provide an opportunity for interested persons to participate	Required	Required
Maintain documentation from the Self Evaluation on file and make available for public inspection for at least three years	Required	Required
Designate an ADA Coordinator	Required	Recommended
Adopt a Grievance Procedure	Required	Recommended
Develop a Transition Plan	Required	Recommended
ODOT. (n.d.). Ada Transition Plan Template and Resources - Ohio. https://www.tran assistance/ada-transition	sportation.ohio.gov/pr	ograms/Itap/technical-

LEGAL REQUIREMENTS

The federal legislation known as the Americans with Disabilities Act (ADA), enacted on July 26, 1990, provides comprehensive civil rights protections to persons with disabilities in the areas of employment, state and local government services, and access to public accommodations, transportation, and telecommunications.

Title II specifically applies to "public entities" (state and local governments) and the programs, services, and activities they deliver. Title II, Article 8, requires public entities to take several steps designed to achieve compliance. Federal mandates require the Transition Plan shall, at a minimum include:

- 1. A list of the physical barriers in a public entity's facilities that limit the accessibility of its programs, activities, or services to individuals with disabilities.
- 2. A detailed outline of the methods to be utilized to remove these barriers and make the facilities accessible.
- 3. The schedule for taking the necessary steps to achieve compliance with Title II.
- 4. The name of the official responsible for the plan's implementation.

Transition Plans provide a method for public entities to schedule and implement required ADA improvements to existing streets and sidewalks. Before a Transition Plan can be developed, however, an inventory of the current public road rights-of-way including curb ramps and sidewalks must first be developed.

OBSTACLES TO THE PUBLIC RIGHTS-OF-WAY

To improve the pedestrian paths within the public road rights-of-way, the Village of Bluffton worked with the Ohio Department of Transportation (ODOT) and Regional Planning Commission. The Village of Bluffton, ODOT and the Regional Planning Commission have worked to identify available, programmatic federal and state funding to help underwrite the construction of sidewalks. The Regional Planning Commission also worked with the Village to identify barriers within the public rights-of-way including curbs, sidewalks, pedestrian crossings, and parking lots. Furthermore, the Village of Bluffton was also chosen as one of only four communities in Ohio to participate in the grant-funded 2022 Ohio Action Institute to create a Complete Streets Policy that addresses public accessibility issues, among many others. During this process, a Community Task Force was able to work with the Allen County Public Health Department's Creating Healthy Communities Program, Lima-Allen County Regional Planning Commission, the Ohio Department of Health, Toole Design Group, and Smart Growth America - National Complete Streets Coalition.

Village officials were ultimately able to address a prioritized list of improvements based on an inventory of existing land use activities, and publicly owned parcels identified on Map A in the appendix. Field surveys/inspections and GIS mapping were employed before the public planning process to expedite informed decision-making. The public right-of-way serving government offices, downtown core areas, parks, public

and quasi-public buildings and residential areas were of critical importance. Such data constitutes the foundation of the Transition Plan.

As a result of the inventory and the public planning process, the Village of Bluffton has identified and assessed obstacles in the public rights-of-way. The Village adopted a proactive approach to removing barriers in the public, predicated upon public comment/complaints, and ensuring that all future construction/repair within the road rights-of-way, regardless of funding source, will in a build-out scenario, ensure compliance with ADA design standards within Village rights-of-way.

BARRIER REMOVAL PRIORITIES

The Village of Bluffton based barrier removal priorities on three (3) factors: location, use, and relative accessibility within the public road rights-of-way. The Village identified Plan priorities as follows:

- 1. Rights-of-way serving government and public facilities
- 2. Rights-of-way serving commercial services and employment centers
- 3. Rights-of-way serving other land uses

Accessibility Condition

The Village worked to identify the relative accessibility of the public rightsof-way during the inventory phase, survey phase and public comment period.

Priority Ranking

To determine the overall priority of specific improvements to enhance accessibility within the public rights-of-way, the following matrix was used.

PRIORITY	OF CAPITAL IM	PROVEMENTS N	EEDED
Land Use Type	Locations Serving Government Facilities	Commercial Services & Employment Centers	Other Land Uses
	Primary Concern	Secondary Concern	Tertiary Concern

ADA legislation is intended to ensure civic access to all residents. Voting and participating in public meetings (e.g. Village council, school board, etc.) are requisite opportunities for American citizenship and shall not be denied on the basis of abilities. Buildings/areas hosting those events shall be improved prior to less critical locations or those events shall be moved to accessible properties. The priority of improvements is based on identifying which of the public rights-of-ways serve a particular area/site within the Village, and the accessibility of the rights-of-way barriers. Appendix A identifies a list of properties and their overall accessibility.

Public Comment/Complaint Process

The public comment/complaint opportunity is everlasting and an integral part of the Transition Plan as a living document. Public complaints or requests help drive the prioritization of improvements. To file a complaint or a request regarding the accessibility of a sidewalk or curb ramp, interested parties are urged to contact the ADA Coordinator in writing and describe the issue in detail, including the location. The ADA Coordinator will inspect and document the need for further possible action. The ADA Coordinator will record the formal response and reply to the complainant/requestor. All complaints or requests will be kept on file and will include the response. Appendix B contains the Village of Bluffton Public Comment/Complaint Form for Pedestrian Facilities in the Public Rights-of-Way. The Village of Bluffton will continue to accept commentary on ADA issues in perpetuity.

New Construction & Alterations

To ensure the correct design of curb ramps, sidewalks, and crosswalks in new construction and alterations within the public rights-of-way, the Village of Bluffton will follow the Ohio Department of Transportation (ODOT) design specifications (see Appendix C). Moreover, whenever there is an alteration, intersection, roadway improvement project or new construction project, any affected curb ramp, sidewalk, and/or crosswalks within the affected area will be rebuilt to such ADA design guidelines. The Village will 5' sidewalk minimum of widths whenever federal require а MPO/ODOT/DOT monies are used in financing such improvements.

To improve accessibility the Village may choose to integrate other Public Right-of-Way Accessibility Guidelines (PROWAG) design standards into certain projects where feasible and reasonable. Although the industry expectation expects that PROWAG criteria will replace the current Americans with Disabilities Act Accessibility Guidelines (ADAAG), there has not been a formal movement to change the requirements.

There is some overlap between PROWAG and ADAAG, but other improvements may be made by implementing PROWAG guidance if there is a demand for such provisions. On-street parking, for instance, is addressed in PROWAG, where ADAAG has no guidance on the number of ADA spots on-street. If the Village chooses to improve accessibility beyond ADA requirements, officials may choose to add on-street parking for the ADA community. The only on-street ADA parking is located on Vine Street which may be closed according to the Village's comprehensive plan. PROWAG calls for a minimum of 1 ADA parking spot for every 25 – 100 spaces per block.

SCHEDULE

As opportunity allows, the Village of Bluffton will make efforts to improve the ADA Accessibility of pedestrian facilities in the public rights-of-way. At this time, the Village of Bluffton has budgeted \$25,000 annually for sidewalk improvements. There is a 5-10 year plan for streets to be scheduled for ADA compliance before reevaluating for the ADA Transition Plan update. Village properties shall be evaluated for compliance a minimum of every 5 years in perpetuity. LACRPC is a Metropolitan Planning Organization whose ADA focus falls within the public road rightsof-way. Bluffton shall evaluate its public buildings, parking facilities, website and other properties subject to ADA legislation.

Note that this schedule is flexible, as changes may occur such as additional funding, storms, improvements due to power and electric companies, etc. There will be times when it is technically infeasible to provide technical compliance: for example, if clear space at the top of the ramp is obstructed by a building, or the angle of the approach is so extreme as to prevent a reasonable slope for a ramp in both directions. The inventory process may not account for such situations and could show a high-priority rating when all feasible actions have been taken.

Additionally, given a program as comprehensive as the Village's pedestrian network, the Village will follow the concept of "program access" under Title II of the ADA. Program access does not necessarily require an entity to make every approach of each of its existing facilities accessible to and usable by individuals with disabilities, as long as the program as a whole is accessible. Under this concept, the Village may choose not to install a sidewalk at some locations (or to install them as a lower priority later), as long as a reasonable path of travel is available even without a compliant sidewalk.

RESPONSIBLE INDIVIDUAL

The official responsible for the implementation of the Village of Bluffton's ADA Transition Plan for the pedestrian facilities in the public rights-of-way is:

Mr. Jesse Blackburn Village Administrator Phone Number: 419-358-2066 Website: https://www.bluffton-ohio.com/

PUBLIC INPUT

The Village of Bluffton provided opportunities for individuals to comment on this Transition Plan, which included:

- DRAFT and FINAL Document (Transition Plan) made available on the Village website.
- Public Meetings (held on the second and fourth Mondays of every Month at 7 pm on the third floor of the Town Hall).
- Open house and presentation at a public meeting scheduled for July 8, 2024.

The Village of Bluffton published a legal notice in the largest newspaper of general circulation, *The Lima News* starting on June 26, 2024. The notice also ran in the *Bluffton Icon* on June 27, 2024. (See Appendix E) The legal notice announced the availability of the Draft ADA Transition Plan at the Village Building with easy public access. Hard copies of the finalized plan have been made available at the Town Hall. The Village website published notices and provided instructions regarding the timetable for comments and where to send them. Public comments were accepted for no less than 30 days and continue to be accepted today. The form for public comments/concerns is attached as Appendix B.

Formal adoption of the ADA Transition Plan is currently scheduled to take place on September 12, 2024. Thereafter, the Transition Plan will be available on the Village website and by written formal request to the ADA Coordinator.

APPENDIX A:

PEDESTRIAN FACILITIES/PUBLIC RIGHTS-OF-WAY (PFPROW) INVENTORY

The Village of Bluffton partnered with the Lima-Allen County Regional Planning Commission to share the evaluation of pedestrian facilities within its public rights-of-way. The facilities include:

- Approximately 25 total miles of 4' 5' sidewalk
- 270 curb ramps
- Nine miles of walk/bike path (and growing)
- Two ADA-compliant traffic signals
- Three pedestrian-activated Rapid Rectangular Flashing Beacons (RRFBs) at prioritized crosswalks


The Village of Bluffton had been seeking accessible pathways for all users before the conception of this Plan. Bluffton decision-makers have emphasized active transportation with a complete streets policy and sidewalk ordinances, thus properly designed, accessible facilities have been a goal of Village efforts. Per square mile, Bluffton is as walkable as anywhere in Allen County, largely due to the condition of the sidewalk network which is complemented by the ever-expanding network of multiuse trails.

The Bluffton bike trail network is currently growing to reach down State Route 103 to the largest commercial district aside from downtown. Before the construction of the new path, the area was not connected to the pedestrian network. After the project is completed, the village will be connected to the SR 103 corridor near Interstate 75 with a brand new, accessible path that ties into the 9 miles of network already established.

In many municipalities, the most frequent offender of road right-of-way noncompliance is curb ramps. Bluffton has been maintaining a curb ramp inventory for ramps within the Village jurisdiction. Of the 270 ramps in Bluffton, about 125 need revamping before ADA compliance is reached. These ramps will be scheduled for improvement according to the priorities described on page three of this document.

The remaining right-of-way facilities in Bluffton are in very good condition. There are two traffic signals in the village, both on Main Street. Each signal is outfitted with accessible pedestrian signals (APS) which ADAAG does not require, but rather a PROWAG requirement that provides an additional resource to visually impaired network users. Crosswalks are clearly visible at each location.

The Village passed Ordinance 08-18 on July 23, 2018, mandating that sidewalks shall be kept in good condition. The sidewalk network has very few instances of noncompliance. The sidewalk network is perhaps the best in LACRPC's planning area. There is less than 5% of the network in a non-compliant state. The area with the longest stretch of noncompliance in the Village is through the parking lot at 131 Cherry Street. Pictured below, the sidewalk does not extend through the blacktop making it difficult for visually impaired users to stay on the right path.



	mps to be cor	npleted_						
Vest					East			
	Spring	Riley	3		1	Thurman	Washington	
	Spring	W. Elm	2			E. Elm	Thurman	
	Spring	Franklin	3			Cherry	Vance	
	Spring	College	4			E. Elm	Vance	
	Campus	Bentley		remove 1		Cherry	Mound	4
	Grove	Bentley	4			Cherry	Geiger	
	Grove	Lawn	3			Cherry	Huber	
	Grove	Jackson	4			Mound	Huber	
	Jackson	Kibler	4			E. Elm	Eastland	
	Jackson	High	2			College	Swiss	
	Jackson	College	4			College	Sally	2
	Jackson	Franklin	4			College	Geiger	:
	Jackson	Church	4			College	Mound	
	Jackson	Vine	3			College	Railroad	2
	Jackson	W. Elm	4			Harmon	Poplar	
	Jackson	Riley	2			Harmon	Kibler	
	Lawn	Riley	2			Harmon	Garau	
	Lawn	W. Elm	4					
	Lawn	Vine	1			? No conne	ctivity	
	Lawn	Franklin	4			??? Private	drive are they re	quired
	Lawn	College	4			*** Schedu	led for 2023	
	Lawn	Kibler	2					
	Richland	Riley Creek Court	2					
	Riley	N. Main	2					
		-	71	West total				32
							Total	103
ossible	connectivity are	eas						
South sid	e of Cherry St	from County Line to -	Greding					
outri siu			Greanig					
outh sid	e of College Av	e. VP path - Albert o	r remove shor	t section hea	ded "west"			
N. Lawn A	Ave 138 W. W	/ashington						
			5 204 15				+ +	
. Lawn A	ve Kibler st n	orth 3 properties - 29	95, 291, and 26	95. Lawn				
L Castler	at Milhard Da	Aleshington Dil						
v. Spring	at Wilbur Bracy	/-Washington-Riley			1			

		Existing	Compliant	Non complia	ant			Existing	Compliant	Non compliant
Main	Beaver	2	. 2	2 0		Hillcrest	Riley	(0 0	0
Main	Parkview	2	2	2 0		Hillcrest	Shannon	(0 0	0
Main	Bentley	2	2	2 0		Hillcrest	Chrystal	(0 0	C
Main	, Garau	2	2			Hillcrest	Richland	(0 0	
Main	Kibler	4							-	-
Main	Poplar	2				Richland	Shannon	(0 0	C
Main	Grove	2				Richland	Riley Creek Ct.			
Main	High	2				Internatio	niney creek et.		., .	
		2				Riley	Liuntors Dun	(0 0	0
Main	College						Hunters Run			
Main	Franklin	2				Riley	Hunters Run	(-	
Main	Church	2				Riley	Polo	(0 0	C
Main	Cherry	2								
Main	Vine	3	3	0		Riverbend	Augsburger	1	1	0
Main	Elm	4	. 4	۰ I		Riverbend	Hawthorn	2	2 2	0
Main	Jefferson	4	. 4	0		Riverbend	Locust		3 3	0
Main	Washington	4	. 4	L 0		Riverbend	Birch		3 2	1
Main	Riley	4	2	2 2		Riverbend	Sycamore	1	2 2	0
Main	Lake	2				Riverbend	Crimson Maple	2		
Main	Snider	(ennisennapie			
Main	County Line		-	-		Harmon	Garau	4	4 3	1
IVIdITI	County Line			, 0		Harmon	Kibler		-	
1					-					
Jackson	Kibler	2	-			Harmon	Poplar	2		
Jackson	Grove	4	-			Harmon	College	2	2 0	2
Jackson	High	4						r		
Jackson	College	2	-			College	Lincoln way	1		
Jackson	Franklin	4	. 0			College	Railroad	2	2 0	
Jackson	Middle school	1	. 0	2		College	Susan	(0 0	0
Jackson	Church	4	. 0			College	Mound	3	3 0	
Jackson	Vine	4				College	Geiger	2		1
Jackson	Elm	4				College	Albert	(
Jackson	Jefferson		-			College	Pathway			
Jackson	Washington					College	Sally			
		2					Swiss			
Jackson	Riley	4		2 Z		College				
-		-	-		1	College	Salome	2		
Lawn	Kibler	2				College	Jared	2		
Lawn	Grove	4				College	Ethan	2		
Lawn	Campus	1				College	Wilhelm	1		
Lawn	High	2	. 4	0		College	Greding	4	4 4	0
Lawn	College	4	. 0) 4		College	County Line		3 3	0
Lawn	Franklin	2	0) 4						
Lawn	Vine	4	. 3	1		Bern	County Line	(0 0	1
Lawn	Elm	L	-			Bern	Lausanne	(
Lawn	Jefferson	2	-			bern	Lausanne		, .	0
						Laucanno	Pacol	(0 0	0
Lawn	Washington					Lausanne	Basel	, i	0	0
Lawn	Riley	2	0	2						-
	l	-	-		1	Greding	Anna	2		
Spring	High	3				Greding	Luise	2	2 2	0
Spring	College	2	. 0) 4						
Spring	Franklin	2	. 0	2		Cherry	Lincoln way	2	2 0	2
Spring	Vine	2	2	2 0		Cherry	Vance	1	2 0	2
Spring	Elm	4	. 2	2 2		Cherry	Railroad	2	2 2	0
Spring	Washington	1	. 1		connectivity	,	Mound	4		
Spring	Riley	3				Cherry	Geiger	2		
Spring	Snider					Cherry	Huber	2		
Shing	Silidei			, 0						
Kibler	Dikorath			-		Cherry	Greding	1		
Kibler	Bike path	1				Cherry	County Line	:	3 3	1
Kibler	Grove	3	0) 3	l					
		-	-			Mound	Huber	2	2 0	3
Campus	College View	2								
Campus	Ropp Hall	2	1	. 1		Elm	Huber	Ĩ		
						Elm	Westland	(0 0	0
Bentley	Harmon	1	. 1	. 0		Elm	Eastland	2	2 0	2
Bentley	Campus	1			remove?	Elm	County Line	1		
Bentley	Sunset	(•	
Bentley	University	2				Thurman	Washington	:		0
Bentley	Elm	2				marman			- <u> </u>	. 0
						lofforar	Thurmon			
Bentley	Garmatter	(Jefferson	Thurman	4		
Bentley	Richland	3				Jefferson	Vance		-	
Bentley	Magnolia	2				Jefferson	Huber	2		
Bentley	Riley	2				Jefferson	County Line	2	2 2	0
Bentley	Polo	2	0	2	*					
						Lake	County Line	(0 0	0
	Brookwood	2	2	2 0						
Elm	BIOOKWOOU	2				103	Citizens	2	2 2	0
	Diller			Ť		103	Daves way			
		4			1	103	Commerce			
Elm	Diller									
Elm Garmatter	Diller Riley	(2		
Elm Garmatter Garmatter	Diller Riley Shannon	(C	0 0		103	Pocono	(0 0	0
Elm Garmatter	Diller Riley	(C	0 0					0 0	0
Elm Garmatter Garmatter	Diller Riley Shannon	(C	0 0		103	Pocono Navajo	(0 0 0 0	0
Elm Garmatter Garmatter Garmatter	Diller Riley Shannon Eugro	(C	0 0		103	Pocono	(0 0 0 0	0
Garmatter Garmatter	Diller Riley Shannon	(C	0 0		103	Pocono Navajo	(0 0 0 0	

Rating: 5= Excellent, 4=	= Good, 3= Fai	r, 2= Poor, 1=				Noncom
Failing Street	Last Year Worked On	Type of Maint.	Rati ng	Comment s	<u>Age</u> <u>Level</u> 15+ yrs	pliant ADA Ramps
Albert St.						
		1 1/2" Grind &				
College to Sara	2020	Overlay	5	None		
Anna Ct.	2022	Crack Seal	4	None		
Assessment Dat	0045	2" Grind and	_			
Augsburger Rd.	2015	Overlay 2" Grind and	5			
Basel Ave.	2017	Overlay	5	None		
Dusci Avc.	2017	2" Grind and		None		
Beaver St.	2021	Overlay	4	None		
Bentley Rd.						
•		2" Grind and				
Grove to Campus View	2016	Overlay	5	None		
Campus View to		2" Grind and	_			
Sunset	2018	Overlay	5	bike path		
Support to Flm	2018	2" Grind and	5	hiko noth		
Sunset to Elm	2016	Overlay 2" Grind and	5	bike path		
Elm to Richland	2022	Overlay	5	None		
	2022	2" Grind and				
Richland to Riley	2022	Overlay	5	None		
		2" Grind and				
Riley to Corp. Limit	2022	Overlay	5	None		
Main to I-75 Overpass		_				
I-75 Overpass to Corp	0045	2" Grind and	_			
Limit	2015	Overlay 2" Grind and	5			
Berne	2017	Overlay	5			
Derrie	2017	2" Grind and	5			
Birch Ct.	2018	Overlay	5	None		
Brookwood	2017	reconstruction	5			
Campus Dr.						
		1 1/2" Grind &				
College View to Bentley	2020	Overlay	5	None		
Cherry St.						
	0010	2" Grind and	_	2012 Water		
County Line to Greding	2013	Overlay	5	Project		
Greding to Huber	2013	2" Grind and Overlay	5	2012 Water		
Greating to Huber	2013	2" Grind and	5	Project		
Huber to Geiger	2013	Overlay	5	2012 Water Project		
gu		2" Grind and		2012 Water		
Geiger to Mound	2013	Overlay	5	Project		
		2" Grind and		2012 Water		
Mound to Railroad	2013	Overlay	5	Project		
Poilroad to Vance	2024	Popportruction	F	County		
Railroad to Vance Vance to Main	2021 2011	Reconstruction 2" Grind and	5 5	Project None		

		Overlay		
		2" Grind and		
Church St.	2016	Overlay	5	None
Citizen's Parkway	2017		5	None
College Ave.				
		2" Grind and		
County Line to Greding	2014	Overlay	5	None
		2" Grind and		
Greding to Ethan	2014	Overlay	5	None
Ethen to Oslama	0011	2" Grind and	_	News
Ethan to Salome	2014	Overlay 2" Grind and	5	None
Salome to Sally	2014	Overlay	5	None
		2" Grind and		
Sally to Albert	2014	Overlay	5	None
	2015	Remove Concrete	F	
Albert to Geiger	2015	and Pave 2" Grind and	5	
Geiger to Mound	2017	Overlay	5	None
	2011	2" Grind and	Ŭ	
Mound to Susan	2017	Overlay	5	None
		2" Grind and		
Susan to Railroad	2017	Overlay	5	None
Dellare Lte Llevere	0047	2" Grind and	_	
Railroad to Harmon	2017	Overlay 2" Grind and	5	
Triplett to Main St	2017	Overlay	5	None
	2017	2" Grind and	5	None
Main St. to Jackson	2005	Overlay	3	None
		2" Grind and		
Jackson to Lawn	2006	Overlay	3	None
		2" Grind and		
Lawn to Spring	2006	Overlay	3	None
College View	2020	1 1/2" Grind & Overlay	5	None
Commerce Drive	2020	Ovenay	4	None
		2" Grind and	4	none
SR 103 back 250 ft.	2014	Overlay	5	
County Line Rd				
		2" Grind and		
Main St. to Lake Dr	2018	Overlay	5	
		2" Grind and		
Lake to SR 103	2014	Overlay	5	
SR 103 to E. Elm	2018	2" Grind and Overlay	5	None
	2010	2" Grind and	5	None
E. Elm to Cherry	2018	Overlay	5	None
		2" Grind and		
Cherry to College Ave	2018	Overlay	5	None
		2" Grind and		
College to Corp. Limits	2018	Overlay	5	None
Crivital Disco	2022	2" Grind and	F	News
Crystal Place	2022	Overlay 2" Grind and	5	None
Diller Rd.	2005	2 Grind and Overlay	4	None
E. Elm Street		Ovenay	•	
County Line to		2" Grind and		
Eastland	2017	Overlay	5	
		12		

		2" Grind and		
Eastland to Westland	2017	Overlay	5	
	-	2" Grind and		
Westland to Huber	2017	Overlay	5	
		2" Grind and		
Eastland Dr.	2017	Overlay	5	
Elm St				
Veneo to Thurmon	2012	2" Grind and	F	
Vance to Thurman Thurman to Main St.	2012	Overlay	5 5	
Thurman to Main St.	2012	2" Grind and	<u>с</u>	
Main to Jackson	2012	Overlay	5	None
Jackson to Lawn	2012		5	
Lawn to Spring	2012		5	
Spring to Brookwood	2019	Reconstruction	5	
Brookwood to Diller	2019	Reconstruction	5	
Diller to Bentley	2019	Reconstruction	5	
Differ to Dentitey	2010	2" Grind and		
Ethan Circle	2016	Overlay	5	None
		2" Grind and		
Eugro Ct.	2018	Overlay	5	None
Franklin St.				
.		2" Grind and	_	
Spring to Lawn	2017	Overlay	5	
Lawn to Jackson	2005	2" Grind and	5	None
Lawii to Jackson	2005	Overlay 2" Grind and	5	None
Jackson to Main St.	2011	Overlay	5	None
		2" Grind and		
Garau St.	2021	Overlay	5	None
Garmatter St.				
		2" Grind and		
Bentley to Eugro	2016	Overlay	5	None
Evere to Channen	2010	2" Grind and	F	None
Eugro to Shannon	2016	Overlay 2" Grind and	5	None
Shannon to Riley	2016		5	None
Shannon to Riley Geiger St.	2016	Overlay	5	None
· · · · · · · · · · · · · · · · · · ·	2016		5	None
	2016 2007	Overlay 2" Grind and Overlay	5	None None
Geiger St. Cherry to College Ave	2007	Overlay 2" Grind and Overlay 2" Grind and	4.5	None
Geiger St. Cherry to College Ave College to dead end		Overlay 2" Grind and Overlay		
Geiger St. Cherry to College Ave College to dead end Greding St.	2007 2018	Overlay 2" Grind and Overlay 2" Grind and Overlay	4.5 5	None None
Geiger St. Cherry to College Ave College to dead end Greding St. Cherry to Anna	2007 2018 2021	Overlay 2" Grind and Overlay 2" Grind and Overlay Crack Sealing	4.5 5	None None None
Geiger St. Cherry to College Ave College to dead end Greding St. Cherry to Anna Anna to Louise	2007 2018 2021 2021	Overlay 2" Grind and Overlay 2" Grind and Overlay 2" Grind and Overlay Crack Sealing Crack Sealing	4.5 5 5 5 5	None None None None
Geiger St. Cherry to College Ave College to dead end Greding St. Cherry to Anna Anna to Louise Louise to College	2007 2018 2021 2021 2021 2021	Overlay 2" Grind and Overlay 2" Grind and Overlay 2" Grind and Overlay Crack Sealing Crack Sealing Crack Sealing Crack Sealing	4.5 5 5 5 5 5	None None None None None
Geiger St. Cherry to College Ave College to dead end Greding St. Cherry to Anna Anna to Louise Louise to College College to dead end	2007 2018 2021 2021	Overlay 2" Grind and Overlay 2" Grind and Overlay 2" Grind and Overlay Crack Sealing Crack Sealing	4.5 5 5 5 5	None None None None
Geiger St. Cherry to College Ave College to dead end Greding St. Cherry to Anna Anna to Louise Louise to College College to dead end	2007 2018 2021 2021 2021 2021	Overlay 2" Grind and Overlay 2" Grind and Overlay 2" Grind and Overlay Crack Sealing	4.5 5 5 5 5 5	None None None None None
Geiger St. Cherry to College Ave College to dead end Greding St. Cherry to Anna Anna to Louise Louise to College College to dead end Grove St.	2007 2018 2021 2021 2021 2021 2021	Overlay 2" Grind and Overlay 2" Grind and Overlay 2" Grind and Overlay Crack Sealing Crack Sealing Crack Sealing Crack Sealing 2" Grind and	4.5 5 5 5 5 5 5	None None None None None None 2012 Water
Geiger St. Cherry to College Ave College to dead end Greding St. Cherry to Anna Anna to Louise Louise to College College to dead end	2007 2018 2021 2021 2021 2021	Overlay 2" Grind and Overlay 2" Grind and Overlay Crack Sealing Crack Sealing Crack Sealing Crack Sealing 2" Grind and Overlay	4.5 5 5 5 5 5	None None None None None 2012 Water Project
Geiger St. Cherry to College Ave College to dead end Greding St. Cherry to Anna Anna to Louise Louise to College College to dead end Grove St. Main St. to Jackson	2007 2018 2021 2021 2021 2021 2021 2021	Overlay Overlay 2" Grind and Overlay 2" Grind and Overlay Crack Sealing Overlay 2" Grind and Overlay 2" Grind and Overlay 2" Grind and	4.5 5 5 5 5 5 5 5	None None None None None 2012 Water Project 2012 Water
Geiger St. Cherry to College Ave College to dead end Greding St. Cherry to Anna Anna to Louise Louise to College College to dead end Grove St.	2007 2018 2021 2021 2021 2021 2021	Overlay Overlay 2" Grind and Overlay 2" Grind and Overlay Crack Sealing 2" Grind and Overlay 2" Grind and Overlay 2" Grind and Overlay	4.5 5 5 5 5 5 5	None None None None None 2012 Water Project 2012 Water Project
Geiger St. Cherry to College Ave College to dead end Greding St. Cherry to Anna Anna to Louise Louise to College College to dead end Grove St. Main St. to Jackson Jackson to Lawn	2007 2018 2021 2021 2021 2021 2021 2021	Overlay Overlay 2" Grind and Overlay 2" Grind and Overlay Crack Sealing Crack Sealing Crack Sealing Crack Sealing Crack Sealing 2" Grind and Overlay 2" Grind and	4.5 5 5 5 5 5 5 5	None None None None None 2012 Water Project 2012 Water Project 2012 Water Project
Geiger St. Cherry to College Ave College to dead end Greding St. Cherry to Anna Anna to Louise Louise to College College to dead end Grove St. Main St. to Jackson	2007 2018 2021 2021 2021 2021 2021 2013 2013	Overlay Overlay 2" Grind and Overlay 2" Grind and Overlay Crack Sealing 2" Grind and Overlay 2" Grind and Overlay 2" Grind and Overlay	4.5 5 5 5 5 5 5 5 5 5	None None None None None 2012 Water Project 2012 Water Project

Harmon Rd.				
Depler to Kibler	2014	2" Grind and	F	
Poplar to Kibler	2014	Overlay 2" Grind and	5	
Kibler to Quarry	2011	Overlay	5	
	2011	2" Grind and	Ŭ	
Quarry to Garau	2011	Overlay	5	None
		2" Grind and		
Garau to SR 103	2016	Overlay	5	None
Howthern Ct	2010	2" Grind and	F	None
Hawthorn Ct.	2018	Overlay	5	None
High St.		1 1/2" Grind &		
Spring to Lawn	2020	Overlay	5	None
Opinig to Lawin	2020	1 1/2" Grind &		
Lawn to Jackson	2020	Overlay	5	None
Jackson to Main St.	2002?		4	None
Hillcrest Dr.				
Richland to Crystal		2" Grind and		
Place	2021	Overlay	5	None
Crystal Place to	0004	2" Grind and	_	
Shannon	2021	Overlay 2" Grind and	5	None
Shannon to Riley	2021	Overlay	5	None
Huber St.	2021	Overlay	5	NOTE
		2" Grind and		
Cherry to Mound St.	2010	Overlay	5	
		2" Grind and		
Mound St. to Jefferson	2020	Overlay	5	
		2" Grind and	_	
Hunter's Run	2024	Overlay	5	None
Jackson St.				
Dead End to Kibler	2017	2" Grind and Overlay	5	None
Deau Liiu to Ribiei	2017	2" Grind and	5	NOTE
Kibler to Grove	2013	Overlay	5	
		2" Grind and	-	
Grove to High	2011	Overlay	5	None
		2" Grind and		
High to College	2011	Overlay 2" Grind and	5	None
College to Franklin	2011	2" Grind and Overlay	5	None
		2" Grind and		
Franklin to Church	2011	Overlay	5	None
		2" Grind and		
Church to Vine	2016	Overlay	5	None
	0040	2" Grind and	_	Niews
Vine to Elm	2016	Overlay 2" Grind and	5	None
Elm to Jefferson	2024	2 Grind and Overlay	5	
Jefferson to	2027	2" Grind and	0	
Washington	2024	Overlay	5	
		2" Grind and		
Washington to Riley	2024	Overlay	5	
Jared Circle	2017	Crack Sealing	4.5	
Jefferson St.				
Lawn to Jackson	2024	2" Grind and	5	None

		Overlay			I
		2" Grind and			
Jackson to Main St.	2024	Overlay	5	None	
	2021	2" Grind and	Ű	Phase I	Biorestor
Main St. to Thurman	2019	Overlay	5	project	in '21
		2" Grind and	-	ODOT in	Biorestor
Thurman to Vance	2019	Overlay	5	2010	in '21
		2" Grind and		ODOT in	Biorestor
Vance to Huber	2019	Overlay	5	2010	in '21
		2" Grind and		Phase II	
Huber to County Line	2021	Overlay	5	project	
Kibler St.					
		2" Grind and			
Harmon to Main St.	2021	Overlay	5	None	
		2" Grind and			
Main St. to Jackson	2016	Overlay	5	None	
		2" Grind and			
Jackson to Lawn	2016	Overlay	5	None	
		2" Grind and			
Lawn to Grove	2016	Overlay	5	None	
		2" Grind and			
Lake Dr.	2008	Overlay	5	None	
		2" Grind and			
Lausanne Ave.	2017	Overlay	5		
Lawn Ave.					
		2" Grind and		2012 Water	
Kibler to Grove	2013	Overlay	5	Project	
		2" Grind and		2012 Water	
Grove to High	2013	Overlay	5	Project	
		2" Grind and		2012 Water	
High to College	2013	Overlay	5	Project	
		2" Grind and		2012 Water	
College to Franklin	2013	Overlay	5	Project	
		2" Grind and			
Franklin to Vine	2014	Overlay	5		
		2" Grind and			
Vine to Vine	2014	Overlay	5		
		2" Grind and			
Vine to Elm	2014	Overlay	5		
	0004	2" Grind and	_		
Elm to Jefferson	2024	Overlay	5		
Jefferson to	0004	2" Grind and	F		
Washington	2024	Overlay	5		
Machington to Dila	2024	2" Grind and	F		
Washington to Riley	2024	Overlay 2" Grind and	5		
Locust Ct.	2018		E	None	
		Overlay	5		
Louise Ct.	2021	Crack Sealing	5	None	
Main Street					
Com Limit to Deguar	2011	2" Grind and	F		
Corp Limit to Beaver	2014	Overlay	5		
	2011	2" Grind and	_		
Beaver to SR 103	2014	Overlay	5		
SP 102 to Core	2022	2" Grind and	F	ODOT in	
SR 103 to Garau	2023	Overlay 2" Grind and	5	2023	
Corou to Kibler	2022		F	ODOT in	
Garau to Kibler	2023	Overlay	5	2023	l

	0000	2" Grind and	_	ODOT in
Kibler to Poplar	2023	Overlay	5	2023
Dealer to Oracia	0000	2" Grind and	_	ODOT in
Poplar to Grove	2023	Overlay 2" Grind and	5	2023 ODOT in
Orava ta Ulah	0000		_	
Grove to High	2023	Overlay 2" Grind and	5	2023
High to College	2022		5	ODOT in 2023
High to College	2023	Overlay 2" Grind and	5	ODOT in
College to Franklin	2023	Overlay	5	2023
College to Franklin	2023	2" Grind and	5	ODOT in
Franklin to Cherry	2023	Overlay	5	2023
Trankin to cherry	2023	2" Grind and	5	ODOT in
Cherry to Vine	2023	Overlay	5	2023
	2020	2" Grind and	Ŭ	ODOT in
Vine to Elm	2023	Overlay	5	2023
		2" Grind and	~	ODOT in
Elm to Jefferson	2023	Overlay	5	2023
Jefferson to		2" Grind and		
Washington	2013	Overlay	5	
		2" Grind and		
Washington to Riley	2013	Overlay	5	
		2" Grind and		
Riley to Lake	2013	Overlay	5	
		2" Grind and		
Lake to Snider	2013	Overlay	5	
Snider to County		2" Grind and		
Line/Corp Limit	2013	Overlay	5	
Mound St				
		2" Grind and		
Dead End to College	2018	Overlay	5	
		2" Grind and		
College to Cherry	2013	Overlay	5	
		2" Grind and		
Cherry to Huber	2013	Overlay	5	
Navajo Dr				
Grob Systems to		2" Grind and		
Airport Dr	2013	Overlay	5	
		2" Grind and		
Airport Dr. to Pocono	2013	Overlay	5	
		2" Grind and		
Pocono to Old TR 51	2013	Overlay	5	
Old TR. 51 SR 103 to	0047	2" Grind and	_	
corp limit	2017	Overlay	5	
Deceme Dr	0040	2" Grind and	_	
Pocono Dr.	2013	Overlay	5	
Polo Dr	2022	2" Grind and	F	None
Polo Dr.	2022	Overlay	5	None
Doplar St	2012	2" Grind and	E	
Poplar St.	2012	Overlay 2" Grind and	5	
Railroad St.	2005	2" Grind and Overlay	5	None
	2005	Overlay	5	none
Richland Dr.				
Dead End to Riley	2017	Crock Seeling	F	
Creek Ct.	2017	Crack Sealing	5	2017 Oreals
Riley Creek Ct. to	2017	Crack Scoling	5	2017 Crack
Bentley	2017	Crack Sealing	5	Filling

Roptlov to Hillerost	2022	2" Grind and	5	None
Bentley to Hillcrest	2022	Overlay 2" Grind and	5	none
Hillcrest to Shannon	2022	Overlay	5	None
	2022	Overlay	Ŭ	2017 Crack
Riley Creek Ct.	2017	Crack Sealing	5	Filling
Riley St				U
		2" Grind and		
Bentley to Polo	2012	Overlay	5	
		2" Grind and		
Polo to Shannon	2012	Overlay	5	
Shannon to Hunter's		2" Grind and		
Run	2012	Overlay	5	
Hunter's Run to		2" Grind and	_	
Hillcrest	2012	Overlay	5	
Lillereet to Correction	2012	2" Grind and	_	
Hillcrest to Garmatter	2012	Overlay 2" Grind and	5	
Garmatter to Spring	2012	Overlay	5	
	2012	2" Grind and		
Spring to Lawn	2012	Overlay	5	
opining to Editin	2012	2" Grind and		
Lawn to Jackson	2012	Overlay	5	
		2" Grind and		
Jackson to Main St.	2012	Overlay	5	
Riverbend Dr.				
Augsberger to		2" Grind and		
Hawthorne Ct.	2018	Overlay	4	None
Hawthorne Ct. to		2" Grind and		
Locust Ct.	2018	Overlay	4	None
		2" Grind and		
Locust Ct. to Birch Ct.	2018	Overlay	4	None
Direk Ct. to Successor	2010	2" Grind and	4	None
Birch Ct. to Sycamore	2018	Overlay 2" Grind and	4	None
Sycamore to Dead End	2018	Overlay	4	None
Salome Circle	2018	Crack Sealing	5	None
	2021	2" Grind and	5	
Sara Ln	2003	Overlay	5	Concrete patch 2020
Shannon St.				
		2" Grind and		
Riley to Richland	2021	Overlay	5	None
		2" Grind and		
Richland to Hillcrest	2021	Overlay	5	None
		2" Grind and		
Hillcrest to Garmatter	2021	Overlay	5	None
Snider Rd.				
		2" Grind and		
Main St. to Spring	2011	Overlay	5	None
		2" Grind and		
	0011			
Spring to Corp Limit	2011	Overlay	5	None
Spring to Corp Limit Spring St.	2011	Overlay	5	
Spring St.		Overlay 2" Grind and		BU
	2011 2014	Overlay 2" Grind and Overlay	5	
Spring St. High St to College	2014	Overlay 2" Grind and Overlay 2" Grind and	5	BU
Spring St.		Overlay 2" Grind and Overlay		BU

		Overlay			
		2" Grind and			
Vine to Elm	2015	Overlay	5		
Ville to Eini	2010	2" Grind and	Ŭ		
Elm to Washington	2014	Overlay	5		
	2011	2" Grind and	Ŭ		
Washington to Riley	2014	Overlay	5		
	2011	2" Grind and	Ŭ		
Riley to Snider	2022	Overlay	5		
SR. 103	2022	e ronay	•		
I-75 Exit 140 to Quarry		2" Grind and		ODOT in	
Dr.	2023	Overlay	5	2023	
	2020	2" Grind and	<u> </u>	ODOT in	
Quarry Dr. to Harmon	2023	Overlay	5	2023	
	2023	Road	5	ODOT in	
Harmon to Main St.	2023	reconstruction	5	2023	
Continues as Main St	2020			2020	
See Above					
At Jefferson, continues					
At Sellerson, continues as					
Jefferson to County					
Line					
		2" Grind and		ODOT in	
County Line to Tower	2023	Overlay	5	2023	
Tower to Citizens	2023	2" Grind and	5	ODOT in	
Parkway	2023	Overlay	5	2023	
	2020	2" Grind and	0	ODOT in	
Citizens to Commerce	2023	Overlay	5	2023	
Commerce to I-75 Exit	2020	2" Grind and	0	ODOT in	
142	2023	Overlay	5	2023	
142	2020	2" Grind and	0	2020	
Sunset Dr.	2021	Overlay	4		
		2" Grind and	-		
Susan Dr.	2003	Overlay	5	None	
Swiss Circle	2021	Crack Sealing	5		
	2021	2" Grind and	5		
Sycamore	2018	Overlay	5	None	
Thurman St.	2010	Ovenay		None	
murman St.				Sealed	
Family Dollar to Elm	2000	Overley	F		
Family Dollar to Elm	2009	Overlay 1 1/2" Grind &	5	2015	
Elm to Joffaraan	2020		F		
Elm to Jefferson Jefferson to	2020	Overlay 1 1/2" Grind &	5		
	2020		F		
Washington	2020	Overlay	5		
Weehington to Dilay	2020	1 1/2" Grind &	F		
Washington to Riley	2020	Overlay	5	David 400 ft	
	0000	New	F	Paved 100 ft	
Tower Rd.	2002	Construction	5	103 in	23
Triplett Dr.					
		2" Grind and			
Polpar to College	2010	Overlay	5		
Vance St.					
		2" Grind and			
Cherry to Elm	2011	Overlay	5	None	
		2" Grind and			
Elm to Jefferson	2011	Overlay	5	None	
Vine St.					

		1 1/2" Grind &		
Spring to Lawn	2020	Overlay	5	
		2" Grind and		
Lawn to Jackson	2012	Overlay	5	
		1.5" Grind and	_	
Jackson to Main St.	2017	Overlay	5	
Washington St.				
Dead End to	2020	1 1/2" Grind &	_	
Brookwood	2020	Overlay 1 1/2" Grind &	5	
Brookwood to Spring	2020	Overlay	5	
Diookwood to opinig	2020	1 1/2" Grind &	0	
Spring to Lawn	2020	Overlay	5	None
, ,		1 1/2" Grind &		
Lawn to Jackson	2020	Overlay	5	None
		1 1/2" Grind &	_	
Jackson to Main St.	2020	Overlay	5	None
Main St. to Thurman	2020	1 1/2" Grind & Overlay	5	
	2020	2" Grind and	5	
Westland Dr.	2017	Overlay	5	
Wilhelm Circle	2021	Crack Sealing	5	None
Municipal Parking Lot	2009	Overlay	5	None
			-	
Muni Lot Behind				
Muni Lot Behind Hardware	2014	Overlay	5	
Muni Lot Behind Hardware Public lot beside Fire		New	5	
Muni Lot Behind Hardware Public lot beside Fire Dept.	2014 2020		5	
Muni Lot Behind Hardware		New Construction	5	
Muni Lot Behind Hardware Public lot beside Fire Dept. Alleys	2020	New Construction 2" Grind and		
Muni Lot Behind Hardware Public lot beside Fire Dept.		New Construction 2" Grind and Overlay	5	
Muni Lot Behind Hardware Public lot beside Fire Dept. Alleys	2020	New Construction 2" Grind and		
Muni Lot Behind Hardware Public lot beside Fire Dept. Alleys Behind funeral home Library Alley Main St Alley mid	2020 2017	New Construction 2" Grind and Overlay 2" Grind and	5	
Muni Lot Behind Hardware Public lot beside Fire Dept. Alleys Behind funeral home Library Alley	2020 2017	New Construction 2" Grind and Overlay 2" Grind and	5	
Muni Lot Behind Hardware Public lot beside Fire Dept. Alleys Behind funeral home Library Alley Main St Alley mid	2020 2017	New Construction 2" Grind and Overlay 2" Grind and Overlay	5	
Muni Lot Behind Hardware Public lot beside Fire Dept. Alleys Behind funeral home Library Alley Main St Alley mid block west side Washington to Elm	2020 2017 2015	New Construction 2" Grind and Overlay 2" Grind and Overlay 2" Grind and	5	
Muni Lot BehindHardwarePublic lot beside FireDept.AlleysBehind funeral homeLibrary AlleyMain St Alley midblock west side	2020 2017	New Construction 2" Grind and Overlay 2" Grind and Overlay 2" Grind and Overlay	5	
Muni Lot Behind Hardware Public lot beside Fire Dept. Alleys Behind funeral home Library Alley Main St Alley mid block west side Washington to Elm	2020 2017 2015 2019	New Construction 2" Grind and Overlay 2" Grind and Overlay 2" Grind and Overlay 2" Grind and	5	
Muni Lot Behind Hardware Public lot beside Fire Dept. Alleys Behind funeral home Library Alley Main St Alley mid block west side Washington to Elm	2020 2017 2015	New Construction 2" Grind and Overlay 2" Grind and Overlay 2" Grind and Overlay 2" Grind and Overlay	5	
Muni Lot Behind Hardware Public lot beside Fire Dept. Alleys Behind funeral home Library Alley Main St Alley mid block west side Washington to Elm Elm to Vine	2020 2017 2015 2019 2014	New Construction 2" Grind and Overlay 2" Grind and Overlay 2" Grind and Overlay 2" Grind and Overlay 2" Grind and	5 5 5 5 5	
Muni Lot Behind Hardware Public lot beside Fire Dept. Alleys Behind funeral home Library Alley Main St Alley mid block west side Washington to Elm	2020 2017 2015 2019	New Construction 2" Grind and Overlay 2" Grind and Overlay 2" Grind and Overlay 2" Grind and Overlay	5	
Muni Lot Behind Hardware Public lot beside Fire Dept. Alleys Behind funeral home Library Alley Main St Alley mid block west side Washington to Elm Washington to Elm Church to Franklin Jefferson to Washington	2020 2017 2015 2019 2014	New Construction 2" Grind and Overlay 2" Grind and Overlay 2" Grind and Overlay 2" Grind and Overlay 2" Grind and Overlay	5 5 5 5 5	
Muni Lot Behind Hardware Public lot beside Fire Dept. Alleys Behind funeral home Library Alley Main St Alley mid block west side Washington to Elm Elm to Vine Church to Franklin Church to Franklin Jefferson to Washington	2020 2017 2015 2019 2014 2014	New Construction 2" Grind and Overlay 2" Grind and Overlay 2" Grind and Overlay 2" Grind and Overlay 2" Grind and Overlay 2" Grind and Overlay	5 5 5 5 5	
Muni Lot Behind Hardware Public lot beside Fire Dept. Alleys Behind funeral home Library Alley Main St Alley mid block west side Washington to Elm Elm to Vine Church to Franklin Jefferson to Washington	2020 2017 2015 2019 2014 2014	New Construction 2" Grind and Overlay 2" Grind and Overlay 2" Grind and Overlay 2" Grind and Overlay 2" Grind and Overlay 2" Grind and Overlay	5 5 5 5 5	
Muni Lot Behind Hardware Public lot beside Fire Dept. Alleys Behind funeral home Library Alley Main St Alley mid block west side Washington to Elm Washington to Elm Elm to Vine Church to Franklin Jefferson to Washington Lawn Ave-beside	2020 2017 2015 2019 2014 2014	New Construction 2" Grind and Overlay 2" Grind and Overlay 2" Grind and Overlay 2" Grind and Overlay 2" Grind and Overlay 2" Grind and Overlay	5 5 5 5 5	front 1/2 of lot

<u>Notes</u> 1. Crosswalk Painting

every year 2. Renew Double Yellow as needed (group together as much as possbile) 3. Crack Sealing Needs reviewed on a yearly basis

APPENDIX B:

PUBLIC COMMENT/CONCERN FOR PEDESTRIAN FACILITIES IN THE PUBLIC RIGHTS-OF-WAY

In an attempt to comply with the Americans with Disabilities Act, Mayor Richard Johnson and Jesse Blackburn, Coordinator of the Village of Bluffton ADA Transition Plan, are soliciting public comments and concerns regarding the ADA Transition Plan and pedestrian facilities within the public rights-of-way. Residents are encouraged to participate in the identification of obstacles and the ongoing improvement of public rights-of-ways within the Village of Bluffton.

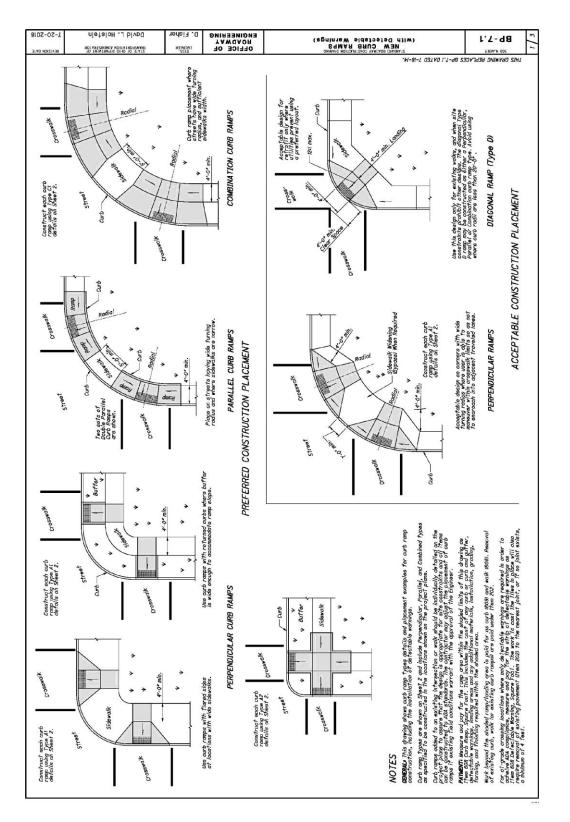
Jesse Blackburn can be reached for comment by telephone at 419-358-2066 or blackburnj@bluffton-ohio.com. Grievance procedures will require the filing of this form available at: <u>https://www.bluffton-ohio.com/</u> and at the Bluffton Town Hall, 154 N. Main Street, Bluffton, Ohio 45817.

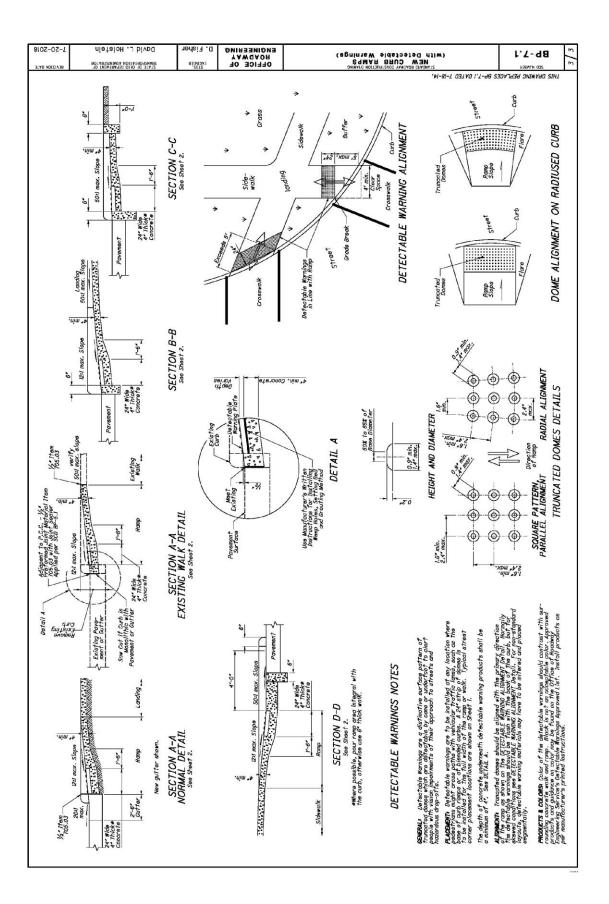
PUBLIC COMMENT/CONCERN & RESPONSE FORM (Please provide specific locations and or pictures of obstacles)

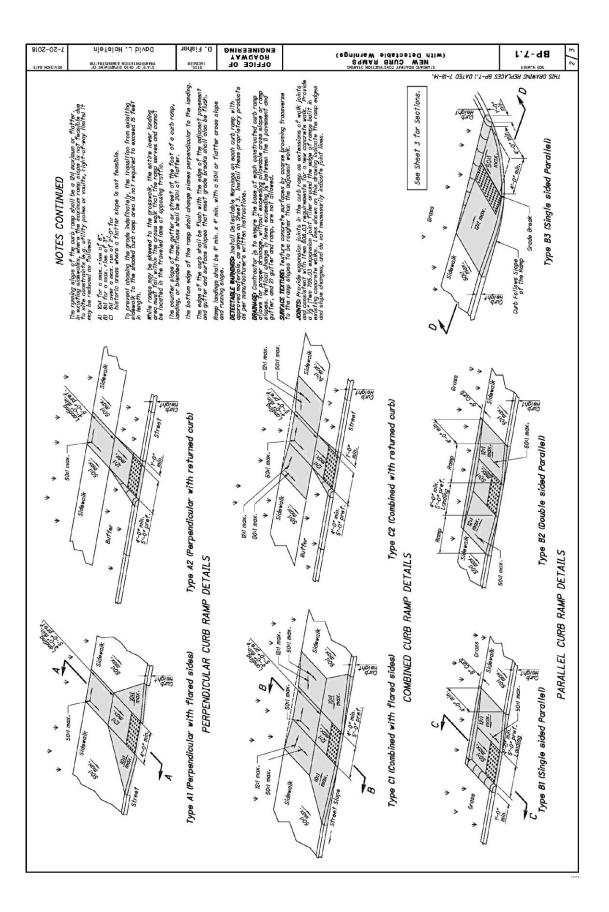
Date of Comments:
Name of Person:
Comments
Comments:
Reenenee
Response:

APPENDIX C:

THE OHIO DEPARTMENT OF TRANSPORTATION (ODOT) DESIGN SPECIFICATIONS







APPENDIX D:

VILLAGE OF BLUFFTON POLICY STATEMENT GOVERNING THE AMERICANS WITH DISABILITIES ACT TRANSITION PLAN & PEDESTRIAN FACILITIES IN THE PUBLIC RIGHTS-OF-WAY

Introduction:

The purpose of this Plan is to ensure that the Village of Bluffton creates reasonably accessible paths of travel in the public rights-of-way for everyone, including people with disabilities. The Village of Bluffton is making a significant and long-term commitment to improving the accessibility of pedestrian facilities and has recently adopted a Complete Streets Policy that addresses ADA accessibility among other items. The Complete Streets Vision statement is as follows: "Thoughtful creation of streets to improve safety and facilitate movement for ALL users in the Bluffton community including pedestrians, cyclists, transit riders and motorists." The Transition Plan will specifically identify physical barriers and prioritize improvements that should be made throughout the Village of Bluffton that most closely relates to Section 6 of the Complete Streets Policy, will describe the existing policies and programs to enhance overall pedestrian accessibility.

Legal Requirements:

The Federal legislation known as the Americans with Disabilities Act (ADA) enacted on July 26, 1990, provides comprehensive civil rights protections to persons with disabilities in the area of employment, state and local government services, and access to public accommodations, transportation and telecommunications.

Title II specifically applies to "public entities" (state and local governments) and the programs, services and activities they deliver. Title II, Article 8, requires public entities to take several steps designed to achieve compliance. The Village Transition Plan will, at a minimum include:

• A list of physical barriers in a public entity's facilities that limit the accessibility of its programs, activities, or services to individuals with disabilities.

- A detailed outline of the methods to be utilized to remove these barriers and make the facilities accessible.
- The schedule for taking the necessary steps to achieve compliance with Title II.
- The name of the official responsible for the plan's implementation.

The Village is in an ongoing process of identifying and assessing obstacles in the public rights-of-way through the use of an Inventory Tool. Barrier removal priorities based on location land use and accessibility conditions are integrated within the inventory process. The public must be aware that their involvement in this plan is a valuable component of Village efforts toward establishing a workable plan of compliance.

Public Complaint:

Public complaints, suggestions and comments are an integral part of the Transition Plan. Public comments may often drive the prioritization of improvements. To file a comment, concern, or request, please contact the ADA Transition Plan Coordinator at 154 N. Main Street, Bluffton, Ohio 45817, by email at blackburnj@bluffton-ohio.com, or by telephone at 419-358-2066.

Public Input:

Public Comment & Response Forms are available on the Village website at the following link: https://www.bluffton-ohio.com/. The Village of Bluffton welcomes your participation and unique outlook as to how the Village can meet ADA requirements. Public involvement in the Village ADA Transition Plan is a valuable component to the Village in compiling a workable plan of compliance. We continue to solicit your additions to the ADA Transition Plan.

Summation:

An inventory of the Village of Bluffton streets is included with this Transition Plan. The inventory reflects a prioritized list of projects necessary to complete ADA requirements. An annual appropriation to bring sidewalks into ADA compliance will work to eliminate barriers and complete the requirements. The Village will reassess priorities annually to better serve the mobility limited and work to ensure reasonable access and ADA compliance within the community.

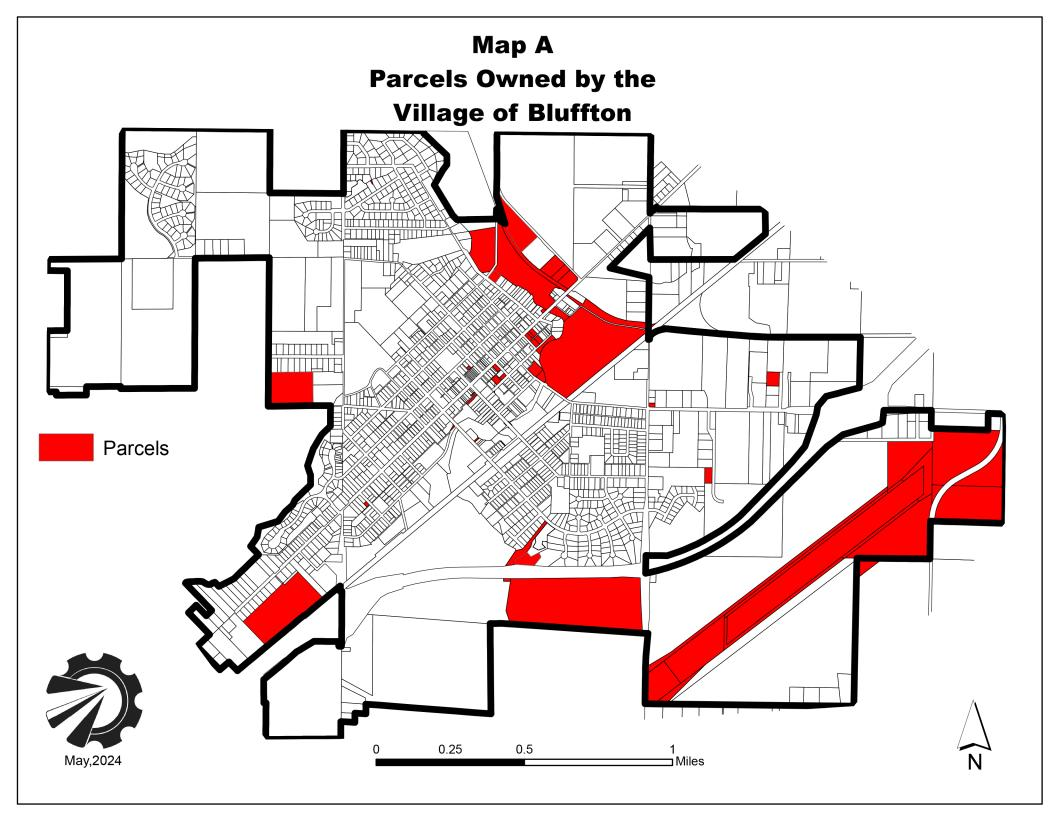
Richard Johnson, Mayor

APPENDIX E:

PUBLIC NOTICE

Please note that the Village of Bluffton is compiling an Americans with Disabilities Act (ADA) Transition Plan. Public involvement is encouraged by The Village of Bluffton through written comments and/or attendance at the Village Council meetings. A presentation of the ADA Transition Plan will be held on Monday, July 8 at 7:00 PM during a regularly scheduled council meeting, which is always held at this time on the second and fourth Monday of each month at the Bluffton Town Hall, located at 154 N. Main Street, Bluffton, Ohio 45817. This and all meetings are open to the public. The ADA Transition Plan will be presented by a representative from the Lima-Allen County Regional Planning Commission. The plan is available for online viewing at <u>www.lacprpc.com</u> and public comment can also be submitted.

The Bluffton Mayor has appointed Village Administrator, Jesse Blackburn, as Coordinator of the Village of Bluffton ADA Transition Plan for pedestrian facilities in the public right-of-way. To file a complaint, request, or offer suggestions regarding the accessibility of a sidewalk or curb ramp, etc. please contact the ADA Coordinator who will inspect and document the concern and possible action. The ADA Coordinator will subsequently respond to the complainant/requestor within 30 days. Mr. Blackburn can be reached by telephone at 419-358-2066, or by email at blackburnj@bluffton-ohio.com.





Tuesday, June 25, 2024

Contact: Megan Kinnear, Public Outreach and Community Program Planner Lima-Allen County Regional Planning Commission mkinnear@lacrpc.com 419-228-1836 ext. 4693

PUBLIC NOTICE:

Please note that the Village of Bluffton is compiling an Americans with Disabilities Act (ADA) Transition Plan. Public involvement is encouraged by The Village of Bluffton through written comments and/or attendance at the Village Council meetings. A presentation of the ADA Transition Plan will be held on Monday, July 8 at 7:00 PM during a regularly scheduled council meeting, which is always held at this time on the second and fourth Monday of each month at the Bluffton Town Hall, located at 154 N. Main Street, Bluffton, Ohio 45817. This and all meetings are open to the public. The ADA Transition Plan will be presented by a representative from the Lima-Allen County Regional Planning Commission. The plan is available for online viewing at <u>www.lacprpc.com</u> and public comment can also be submitted.

The Bluffton Mayor has appointed Village Administrator, Jesse Blackburn, as Coordinator of the Village of Bluffton ADA Transition Plan for pedestrian facilities in the public right-of-way. To file a complaint, request, or offer suggestions regarding the accessibility of a sidewalk or curb ramp, etc. please contact the ADA Coordinator who will inspect and document the concern and possible action. The ADA Coordinator will subsequently respond to the complainant/requestor within 30 days. Mr. Blackburn can be reached by telephone at 419-358-2066, or by email at blackburnj@bluffton-ohio.com.



Bluffton ADA transition plan presentation to be held

By Lima News - June 25, 2024

BLUFFTON — The Lima/Allen County Regional Planning Commission is seeking public comment on the Village of Bluffton's Americans with Disabilities Act transition plan.

To that end, a presentation of the plan will be held at 7 p.m. Monday, July 8 during the regular Bluffton Village Council meeting in the town hall, 154 N. Main St., Bluffton.

Lima News

1.

Bluffton to hold ADA transition plan meeting on July 8 | Bluffton Icon




8/26/24, 1:08 PM











Bluffton to hold ADA transition plan meeting on July 8 | Bluffton Icon

County Regional Planning Commission.

[The plan is no longer available for online viewing]

The Bluffton Mayor has appointed Village Administrator, Jesse Blackburn, as Coordinator of the Village of Bluffton ADA Transition Plan for pedestrian facilities in the public right-of-way. To file a complaint, request, or offer suggestions regarding the accessibility of a sidewalk or curb ramp, etc. please contact the ADA Coordinator who will inspect and document the concern and possible action. The ADA Coordinator will subsequently respond to the complainant/requestor within 30 days. Mr. Blackburn can be reached by telephone at 419-358-2066, or by email at <u>blackburnj@bl</u> <u>uffton-ohio.com</u>.

Section: Public Meetings

Stories Posted This Week

Monday, August 26, 2024

- Registration opens for BPL Fall Storytime
- <u>Excessive Heat Watch issued for August 27</u>
- Bentley Rd closure on August 26
- Outline of Bluffton's proposed American with Disabilities (ADA) Transition Plan
- Walter and Barbara (Wiley) Paxson to celebrate 60th anniversary

Sunday, August 25, 2024

- Pirate volleyball sweeps Aug. 24 tri match
- Weekend Doctor: Vertebrogenic back pain
- <u>School days, school zone</u>
- <u>Pirate football hammers Ben Logan</u>

Saturday, August 24, 2024

- <u>Pirate boys soccer blanked by Trojans</u>
- <u>Agenda for August 26 regular Bluffton council meeting</u>
- <u>August 24 Made in Ada Wilson Football Festival lineup</u>
- Bluffton Schools culture and community, a video introduction
- <u>Wanted: Bluffton Icon reporters</u>
- Beavers men's golf preview for 2024-25

Friday, August 23, 2024

- <u>Bluffton girls soccer defeats Anna</u>
- Jenera and Rawson area barns featured on Hancock Historical tour, Sept 7
- <u>Allen County development update covers \$90M in investements</u>
- <u>Telephone pole replacement with a twist</u>
- Pirate golfers drop dual
- <u>August 26 meeting of Apollo Career Center board of education</u>

Thursday, August 22, 2024

- <u>August 22 classified ads snapshot</u>
- MHCO Concert on the Lawn, Aug. 25
- <u>Take My Breath Away: Cleaning products and asthma</u>
- Join Park Forum at the Buckeye, 5:00-7:00 p.m., August 22
- BACC Lunch & Learn: Northwest Ohio Funding Seminar
- <u>United Way volunteers to participate in Day of Caring</u>

